# Research on Tsunami Hazard and Its Effects on Indonesia Coastal Region

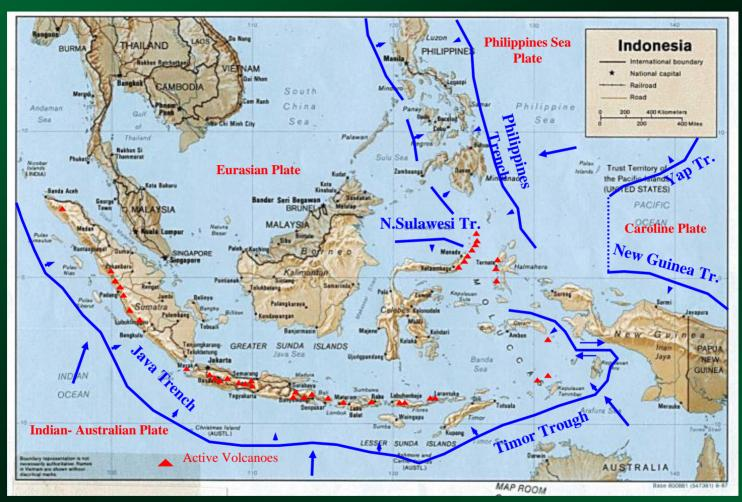
(3 YEARS COOPERATION RESEACH WITH JICA-JAPAN)



Agency for the Assessment and Application of Technology Coastal Dynamics Research Institute (BPDP)

BPPT 2<sup>nd</sup> Building 11<sup>th</sup> Floor Room 1112, Jl.MH. Thamrin 8 Jakarta 10340 Telp. 021-316-9396 Fax. 021-316-9393

Jl. Grafika no. 2, Sekip Bulaksumur, Yogyakarta 55281 Telp: 0274-586-239, Fax: 0274-542-789



- Mangrove is heavily vegetated in South East Asian countries.
  40% mangrove in the world is growing in this area
- Mangrove has important role as a habitat of marine ecology
- Previous studies concluded mangrove as a greenbelt protecting coastal area is effective to reduce tsunami energy

PICTURES OF MANGROVES (RHIZOPHORA SP. are courtesy pictures from several sources )









### **OVERALL GOAL:**

Reduction of tsunami hazard (in Indonesia)

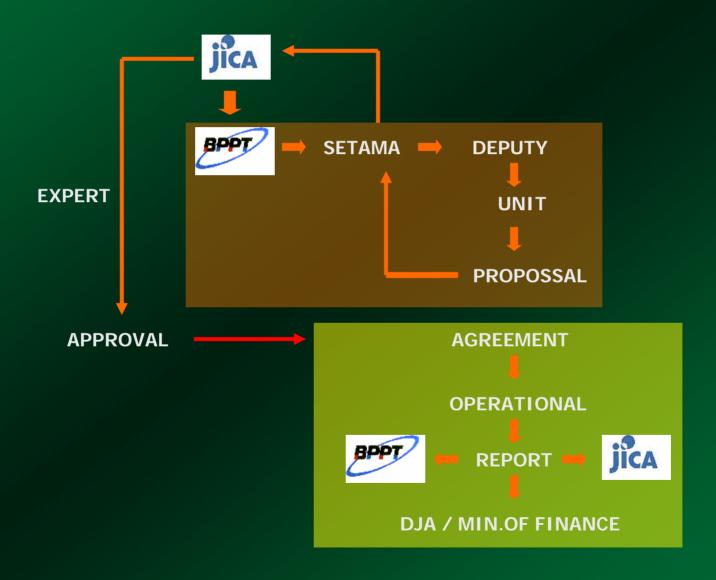
#### PROJECT PURPOSE:

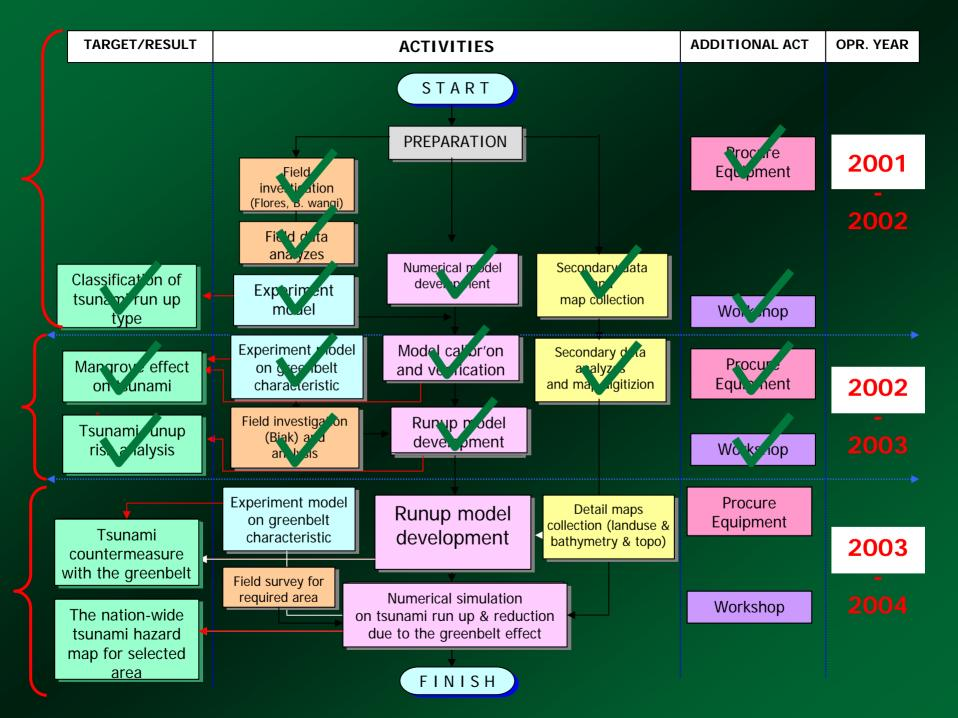
- 1. To make a nation-wide risk map of Tsunami hazard
- 2. To make an effective countermeasure for Tsunami disaster (in laboratory scale)

#### **OUTPUTS:**

- 1. Numerical Model of Tsunami run-up
- 2. Nation-wide risk map of Tsunami hazard
- 3. Experiment results on the effectiveness coastal protection against Tsunami

## **GRANT SCHEME FLOW CHART**





## **Stakeholders**

- I. Ministry of Marine and Fisheries
- II. Meteorology and Geophysics Agency
- III. Ministry of Settlement and Area Infrastructure
- IV. Agency of National Survey and Mapping Coordination
- V. Universities
- VI. Local Government

#### Field Investigation and Data Collection:

Relocation of residents to secure areas inside the land is usually ineffective due to the following reasons:


- •The residents have been quite familiar only with fisheries livelihood.
- There is no land to cultivate in the relocation area, and is not easy to find a job inside the land.
- They believe that tsunami will not come in the near future.
- •In general, they are willing to move the living area some distance from the beach, but with additional condition of secure facilities for anchoring the boats and fast access to this facility from living area.









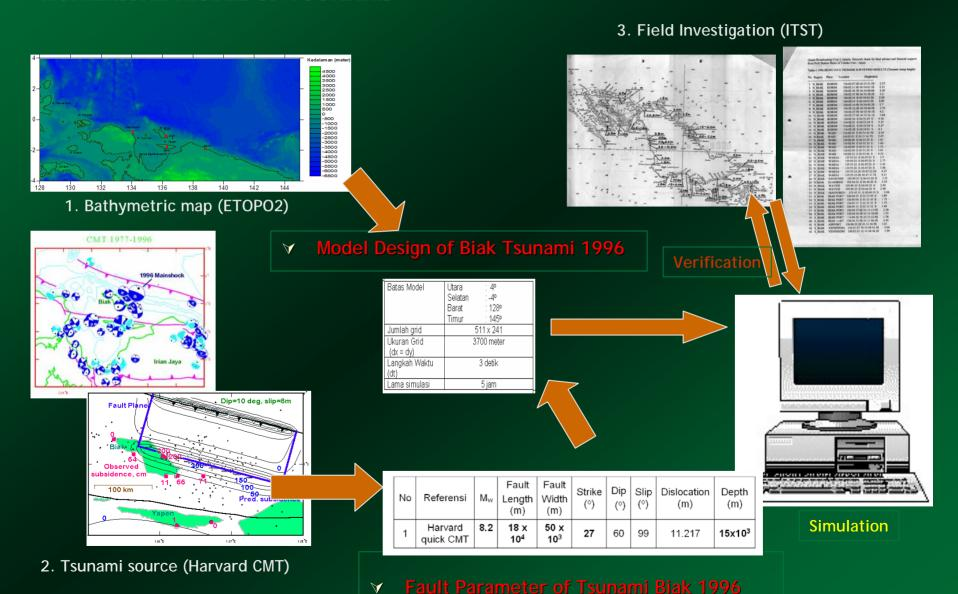




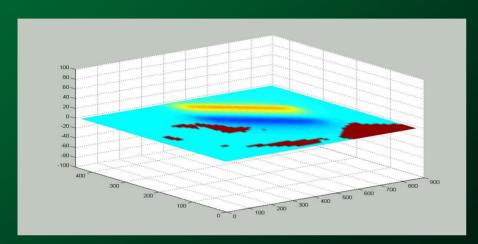




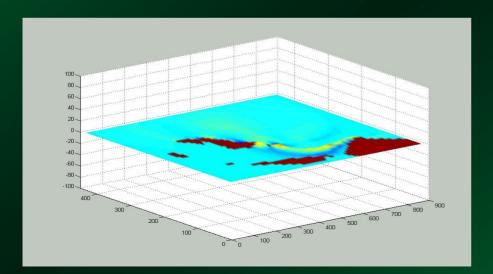
## **NUMERICAL MODEL OF TSUNAMI**

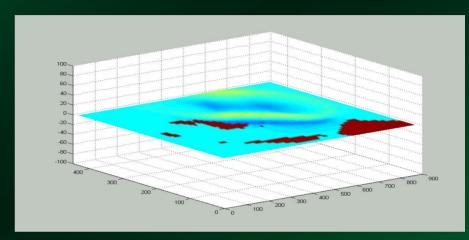


#### Numerical simulation:



Biak tsunami - wave propagation at t = 0



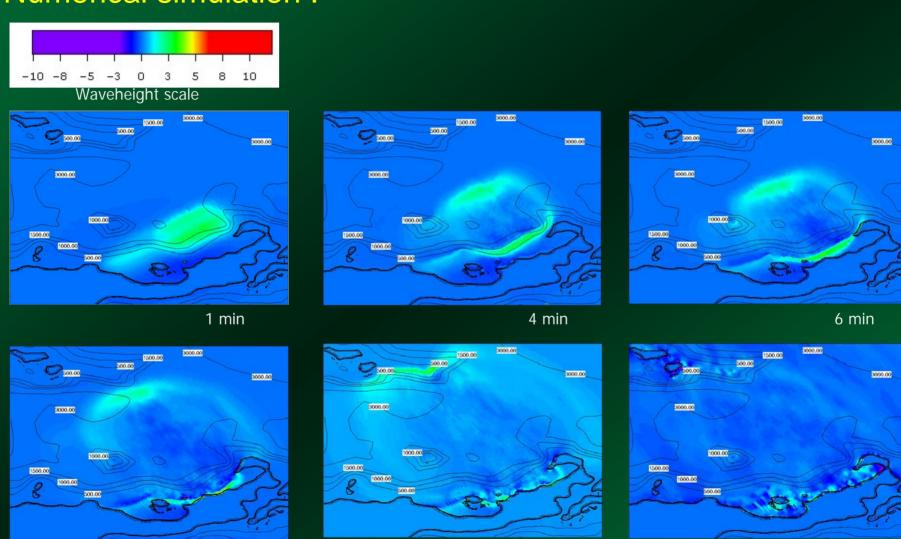


Biak tsunami - wave propagation at t = 5 min

Biak tsunami - wave propagation at t = 20 min

#### Numerical simulation:

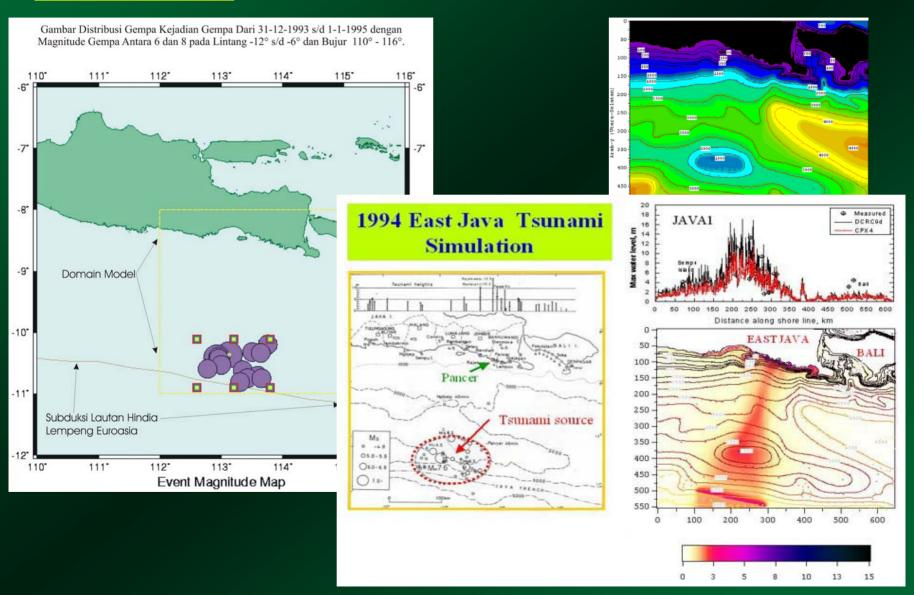
10 min



15 min

50 min


#### **JAWA TIMUR (1994)**



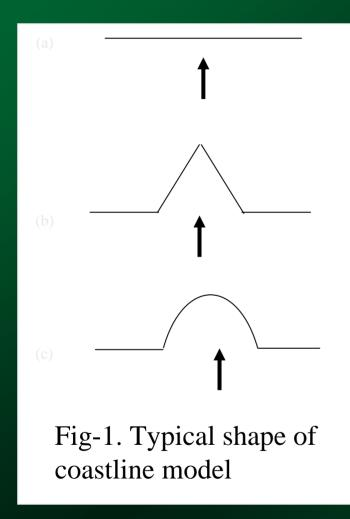
## **Physical Modeling**

#### OBJECTIVES:

- 1. Investigate tsunami runup characteristics in regard with typical coastline shapes.
- 2. Investigate effects of mangrove damper on tsunami runup
- 3. Collect data for calibration of numerical model on tsunami runup on the beach



### **COASTLINE MODEL AND MANGROVE MODEL**



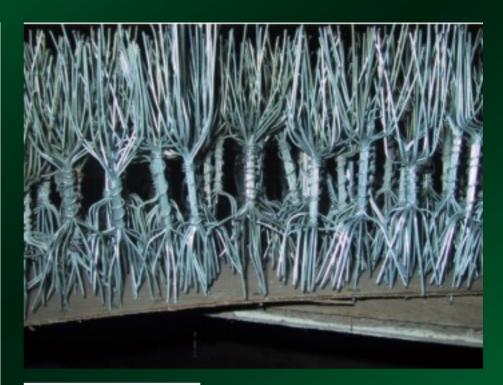
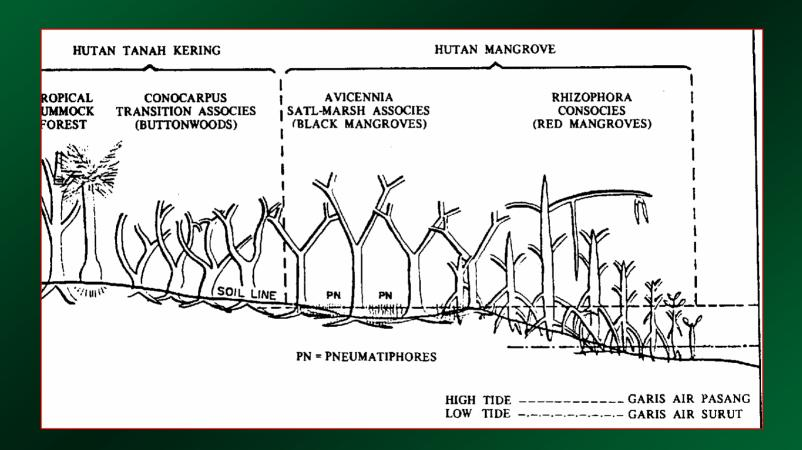


Fig-2. Model of magrove developed for the experiment

#### MANGROVE ZONE PROFILE



## **EXPERIMENT RESULT** *WITHOUT MANGROVE*



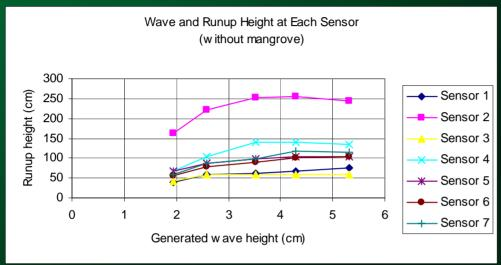


Fig-5. Runup – wave height relation, in case without mangrove

The higher the wave height, the higher the run-up The highest run-up recorded at sensor #2

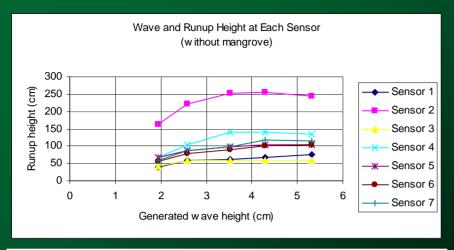


Fig-5. Runup – wave height relation, in case without mangrove

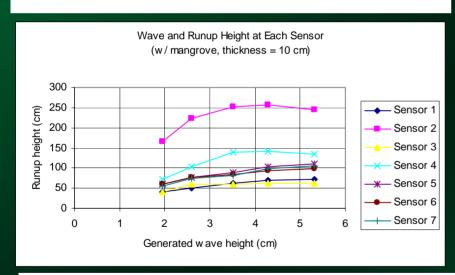
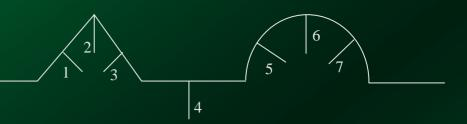


Fig-6. Runup – wave height relation, in case with mangrove of 10 cm width



- √10 cm width reduces runup in average 2,3%
- ✓ 20 cm width reduces runup in average 5,1%

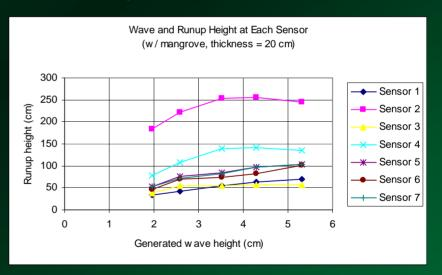



Fig-7. Runup – wave height relation, in case with mangrove of 20 cm width

- 1. Any typical coastline shape has specific effect on tsunami run-up on the beach
- 2. In general, the existence of mangrove at the beach reduce tsunami run-up
- 3. Mangrove elasticity had not been considered in the present research

## Map of Tsunami Risk:





## **Next step**

- Develop tsunami run-up numerical model as well as physical model by including various vegetation and its characteristic
- 2. Make some recommendations & disseminations of the result to local government and related agencies
- 3. Develop national data base and network system for tsunami hazard and its mitigation